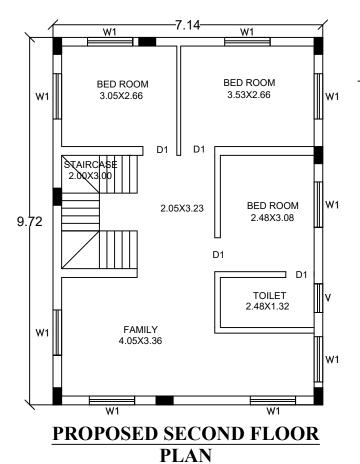


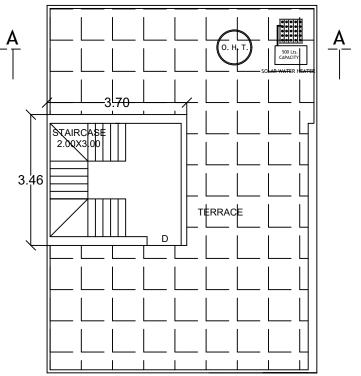
Staircase head



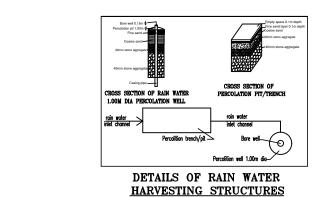
SITE NO:497

ÉX.GF,PR.FF &

9.00M WIDE ROAD







17TH CROSS ROAD

16TH CROSS ROAD

KEY PLAN

20.In case of any false information, misrepresentation of facts, or pending court cases, the plan

(HosadaagiHoodike) Letter No. LD/95/LET/2013, dated: 01-04-2013 :

Applicant / Builder / Owner / Contractor and the construction workers working in the construction site with the "Karnataka Building and Other Construction workers Welfare Board"should be strictly adhered to

list of construction workers engaged at the time of issue of Commencement Certificate. A copy of the same shall also be submitted to the concerned local Engineer in order to inspect the establishment and ensure the registration of establishment and workers working at construction site or work place. 3. The Applicant / Builder / Owner / Contractor shall also inform the changes if any of the list of

in his site or work place who is not registered with the "Karnataka Building and Other Construction

f construction workers in the labour camps / construction sites. 2.List of children of workers shall be furnished by the builder / contractor to the Labour Department

3. Employment of child labour in the construction activities strictly prohibited. 4. Obtaining NOC from the Labour Department before commencing the construction work is a must. 5.BBMP will not be responsible for any dispute that may arise in respect of property in question.

7. THE OWNER / BUILDER SHOULD ENSURE THE REQUIRED SAFETY MEASURES WHILE EXCAVATION FOR BASEMENT/FOUNDATION AND CONSTRUCTING THE BASEMENT/ FOUNDATION/STILT AND UPPER FLOORS WITH REGARD TO THE STABILITY OF THE STRUCTURE, SAFETY OF THE NEIGHBOURS AND CONSTRUCTION LABOURERS. OWNER/BUILDER WILL BE HELD RESPONSIBLE FOR ANY LAPSES IN THIS REGARD.

> The plans are approved in accordance with the acceptance for approval by the Assistant Director of town planning (SOUTH) on date: 27/07/2020 vide lp number: BBMP/AD.COM./SUT/0250/20-21 to terms and conditions laid down along with this building plan approval.

Validity of this approval is two years from the date of issue.

ASSISTANT DIRECTOR OF TOWN PLANNING (SOUTH

This Plan Sanction is issued subject to the following conditions:

Approval Condition:

1.Sanction is accorded for the Residential Building at 568, 16TH CROSS, 6TH PHASE, SARAKKI EXTENSION, J.P.NAGAR, BANGALORE.Bangalore.

a).Consist of 1Ground + 2 upper floors+ terrace floor only. 2. Sanction is accorded for Residential use only. The use of the building shall not be deviated to any other use.

3.32.92 area reserved for car parking shall not be converted for any other purpose. 4. Development charges towards increasing the capacity of water supply, sanitary and power main has to be paid to BWSSB and BESCOM if any.

5. Necessary ducts for running telephone cables, cubicles at ground level for postal services & space for dumping garbage within the premises shall be provided. 6. The applicant shall INSURE all workmen involved in the construction work against any accident

/ untoward incidents arising during the time of construction. 7. The applicant shall not stock any building materials / debris on footpath or on roads or on drains.

The debris shall be removed and transported to near by dumping yard. 8. The applicant shall maintain during construction such barricading as considered necessary to prevent dust, debris & other materials endangering the safety of people / structures etc. in

9. The applicant shall plant at least two trees in the premises.

10.Permission shall be obtained from forest department for cutting trees before the commencement

11.License and approved plans shall be posted in a conspicuous place of the licensed premises. The building license and the copies of sanctioned plans with specifications shall be mounted on a frame and displayed and they shall be made available during inspections. 12.If any owner / builder contravenes the provisions of Building Bye-laws and rules in force, the Architect / Engineer / Supervisor will be informed by the Authority in the first instance, warned in the second instance and cancel the registration if the same is repeated for the third time. 13. Technical personnel, applicant or owner as the case may be shall strictly adhere to the duties and responsibilities specified in Schedule - IV (Bye-law No. 3.6) under sub section IV-8 (e) to (k). 14. The building shall be constructed under the supervision of a registered structural engineer. 15.On completion of foundation or footings before erection of walls on the foundation and in the case of columnar structure before erecting the columns "COMMENCEMENT CERTIFICATE" shall be obtained. 16.Drinking water supplied by BWSSB should not be used for the construction activity of the building. 17. The applicant shall ensure that the Rain Water Harvesting Structures are provided & maintained in good repair for storage of water for non potable purposes or recharge of ground water at all times having a minimum total capacity mentioned in the Bye-law 32(a).

18.If any owner / builder contravenes the provisions of Building Bye-laws and rules in force, the authority will inform the same to the concerned registered Architect / Engineers / Supervisor in the first instance, warn in the second instance and cancel the registration of the professional if the same is repeated for the third time.

19. The Builder / Contractor / Professional responsible for supervision of work shall not shall not materially and structurally deviate the construction from the sanctioned plan, without previous approval of the authority. They shall explain to the owner s about the risk involved in contravention of the provisions of the Act, Rules, Bye-laws, Zoning Regulations, Standing Orders and Policy Orders of

sanction is deemed cancelled.

Special Condition as per Labour Department of Government of Karnataka vide ADDENDUM

2. The Applicant / Builder / Owner / Contractor should submit the Registration of establishment and

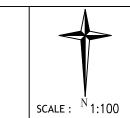
4.At any point of time No Applicant / Builder / Owner / Contractor shall engage a construction worker

1.Accommodation shall be provided for setting up of schools for imparting education to the children o

which is mandatory.

6.In case if the documents submitted in respect of property in question is found to be false or fabricated, the plan sanctioned stands cancelled automatically and legal action will be initiated.

BHRUHAT BENGALURU MAHANAGARA PALIKE



| , , | | | | | | |
|---|--|-----------------------------|--|--|--|--|
| | VERSION DATE: 26/06/2020 | | | | | |
| PROJECT DETAIL: | | | | | | |
| Authority: BBMP | Plot Use: Residential | | | | | |
| Inward_No: BBMP/Ad.Com./SUT/0250/20-21 | Plot SubUse: Residential | | | | | |
| Application Type: Suvarna Parvangi | Land Use Zone: Residential (Main) | | | | | |
| Proposal Type: Building Permission | Plot/Sub Plot No.: 568 | | | | | |
| Nature of Sanction: ADDITION OR EXTENSION | Khata No. (As per Khata Extract): 57-20 | | | | | |
| Location: RING-II | Locality / Street of the property: 16TH C BANGALORE. | CROSS, 6TH PHASE J.P.NAGAR, | | | | |
| Building Line Specified as per Z.R: NA | | | | | | |
| Zone: South | | | | | | |
| Ward: Ward-178 | | | | | | |
| Planning District: 210-Jayanagar | | | | | | |
| AREA DETAILS: | • | SQ.MT | | | | |
| AREA OF PLOT (Minimum) | (A) | 111.4 | | | | |
| NET AREA OF PLOT | (A-Deductions) | 111.4 | | | | |
| COVERAGE CHECK | • | | | | | |
| Permissible Coverage area (| 75.00 %) | 83.5 | | | | |
| Proposed Coverage Area (62 | 2.29 %) | 69.4 | | | | |
| Achieved Net coverage area | (62.29 %) | 69.4 | | | | |
| Balance coverage area left (| 12.71 %) | 14.1 | | | | |
| FAR CHECK | | • | | | | |
| Permissible F.A.R. as per zo | ning regulation 2015 (1.75) | 194.9 | | | | |
| Additional F.A.R within Ring | I and II (for amalgamated plot -) | 0.0 | | | | |
| Allowable TDR Area (60% of | Perm.FAR) | 0.0 | | | | |
| Premium FAR for Plot within | Impact Zone (-) | 0.0 | | | | |
| Total Perm. FAR area (1.75 |) | 194.9 | | | | |
| Residential FAR | 121.1 | | | | | |
| Existing Residential FAR | 28.5 | | | | | |
| Proposed FAR Area | | 149.7 | | | | |
| Achieved Net FAR Area (1.3 | 149.7 | | | | | |
| Balance FAR Area (0.41) | | 45.2 | | | | |
| BUILT UP AREA CHECK | | • | | | | |
| Proposed BuiltUp Area | | 192.4 | | | | |
| Existing BUA Area | | 28.5 | | | | |
| Achieved BuiltUp Area | | 221.0 | | | | |

VERSION NO.: 1.0.13

Approval Date: 07/27/2020 4:30:14 PM

AREA STATEMENT (BBMP)

| Color Notes |
|---------------|
| COLOR INDEX |
| PLOT BOUNDARY |

ABUTTING ROAD PROPOSED WORK (COVERAGE AREA) EXISTING (To be retained) EXISTING (To be demolished)



OWNER / GPA HOLDER'S SIGNATURE OWNER'S ADDRESS WITH ID NUMBER &

JAGADISH.C

CONTACT NUMBER:

Sarakki,16TH CROSS 6TH PHASE JP NAGAR,WARD NO:178.



ARCHITECT/ENGINEER/SUPERVISOR 'S SIGNATURE

KIRAN KUMAR DS

No:338, Talakavery layout, Amruthahalli, Bangalore-92, Mob:9538654099 e-4199/2016-17



PROJECT TITLE:

PLAN SHOWING THE ADDITION AND ALTERATION OF EXISTING & PROPOSED RESIDENTIAL BUILDING ON PROPERTY NO: 568, 16TH CROSS, 6TH PHASE J.P.NAGAR, BANGALORE. WARD NO: 178(OLD NO: 57), PID NO:57-209-568,

DRAWING TITLE:

SHEET NO: 1

SCHEDULE OF JOINERY:

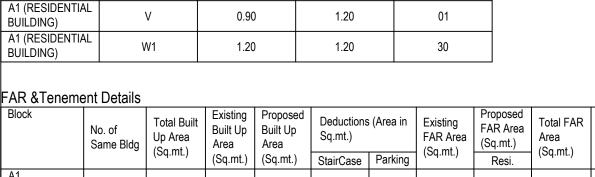
NAME

BLOCK NAME

A1 (RESIDENTIAL

BUILDING)

| Floor Name | Total Built Up Area (Sq.mt.) | Existing Built Up Area | Proposed Built Up Area | Deductions Sq.mt.) | s (Area in | Existing FAR Area | Proposed FAR Area (Sq.mt.) | Total FAR Area (Sq.mt.) | Tnmt (No.) |
|------------------|------------------------------------|------------------------------|------------------------------|-----------------------|------------|----------------------|----------------------------------|-------------------------------|------------|
| | (Sq.III.) | (Sq.mt.) | (Sq.mt.) | StairCase | Parking | (Sq.mt.) | Resi. | | |
| Terrace Floor | 12.80 | 0.00 | 12.80 | 12.80 | 0.00 | 0.00 | 0.00 | 0.00 | 00 |
| Second Floor | 69.40 | 0.00 | 69.40 | 5.00 | 0.00 | 0.00 | 64.40 | 64.40 | 00 |
| First Floor | 69.40 | 0.00 | 69.40 | 12.64 | 0.00 | 0.00 | 56.76 | 56.76 | 01 |
| Ground Floor | 69.40 | 28.56 | 40.84 | 7.92 | 32.92 | 28.56 | 0.00 | 28.56 | 01 |
| Total: | 221.00 | 28.56 | 192.44 | 38.36 | 32.92 | 28.56 | 121.16 | 149.72 | 02 |



HEIGHT

1.20

NOS

02

38.36 | 32.92 | 28.56 | 121.16 |

FRONT ELEVATION

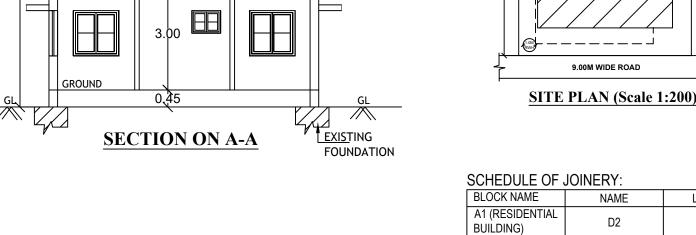
LENGTH

0.76

| Block | No. of Same Bldg | Total Built Up Area (Sq.mt.) | Existing Built Up Area | Proposed Built Up Area | Deductions (Area in Sq.mt.) | | Existing FAR Area | FAR Area | ٠ ا | Proposed FAR Area (Sq.mt.) | Total FAR Area (Sq.mt.) | Tnmt (No.) |
|---------------------------------|---------------------|------------------------------------|------------------------------|------------------------------|-----------------------------|---------|----------------------|----------|----------|----------------------------------|-------------------------------|------------|
| | | (54.1111.) | (Sq.mt.) | (Sq.mt.) | StairCase | Parking | (Sq.IIII.) | Resi. | (Sq.mi.) | | | |
| A1 (RESIDENTIAL BUILDING) | 1 | 221.00 | 28.56 | 192.44 | 38.36 | 32.92 | 28.56 | 121.16 | 149.72 | 02 | | |

| Block :A1 (RESIDENTIAL BUILDING) | | | | | | | | | |
|----------------------------------|------------------------------------|------------------------------|------------------------------|-----------------------|------------|----------------------|----------------------------------|-------------------------------|------------|
| Floor Name | Total Built Up Area (Sq.mt.) | Existing Built Up Area | Proposed Built Up Area | Deductions Sq.mt.) | s (Area in | Existing FAR Area | Proposed FAR Area (Sq.mt.) | Total FAR Area (Sq.mt.) | Tnmt (No.) |
| | (Sq.iii.) | (Sq.mt.) | (Sq.mt.) | StairCase | Parking | (Sq.mt.) | Resi. | (oq.m.) | i |
| Terrace Floor | 12.80 | 0.00 | 12.80 | 12.80 | 0.00 | 0.00 | 0.00 | 0.00 | 00 |
| Second Floor | 69.40 | 0.00 | 69.40 | 5.00 | 0.00 | 0.00 | 64.40 | 64.40 | 00 |
| First Floor | 69.40 | 0.00 | 69.40 | 12.64 | 0.00 | 0.00 | 56.76 | 56.76 | 01 |

192.44



■ PARAPET WALL

R.C.C.ROOF

----0.23M TK BBM WALL

__CHEJJA

- WINDOW

| SCHEDULE OF | JOINERY: | | | |
|------------------------------|----------|--------|--------|-----|
| BLOCK NAME | NAME | LENGTH | HEIGHT | NOS |
| A1 (RESIDENTIAL BUILDING) | D2 | 0.75 | 2.10 | 03 |
| A1 (RESIDENTIAL BUILDING) | D1 | 0.90 | 2.10 | 06 |
| A1 (RESIDENTIAL BUILDING) | MD | 1.06 | 2.10 | 01 |
| A1 (RESIDENTIAL BUILDING) | D | 1.06 | 2.10 | 02 |

| Block USE/SUBL | JSE Details | | | |
|------------------------------|-------------|--------------|------------------------|----------------------------|
| Block Name | Block Use | Block SubUse | Block Structure | Block Land Use Category |
| A1 (RESIDENTIAL BUILDING) | Residential | Residential | Bldg upto 11.5 mt. Ht. | R |

Required Parking(Table 7a)

| rtoquirou r uni | toquirod i dining(rabio ra) | | | | | | | | |
|---------------------------------|-----------------------------|-------------|----------|-------|-------|------------|-------|-------|--|
| Block | Type | SubUse | Area | Units | | Car | | | |
| Name | i ype | Subose | (Sq.mt.) | Reqd. | Prop. | Reqd./Unit | Reqd. | Prop. | |
| A1 (RESIDENTIAL BUILDING) | Residential | Residential | 50 - 225 | 1 | - | 1 | 2 | 2 | |
| | Total : | | - | - | - | - | 2 | 2 | |

Parking Check (Table 7b)

| Vehicle Type | F | Reqd. | Achieved | | | |
|---------------|-----|---------------|----------|---------------|--|--|
| | No. | Area (Sq.mt.) | No. | Area (Sq.mt.) | | |
| Car | 2 | 27.50 | 2 | 27.50 | | |
| Total Car | 2 | 27.50 | 2 | 27.50 | | |
| Other Parking | - | - | - | 5.42 | | |
| Total | | 27.50 | | 32.02 | | |